
Cities in Evolution. Diachronic Transformations of Urban and Rural Settlements, I

VIII AACCP Symposium, Proceedings

Edited by A. Camiz, Z. Ceylanlı and Ö. Özkuvancı



CITIES IN EVOLUTION DIACHRONIC TRANSFORMATIONS OF URBAN AND RURAL SETTLEMENTS Proceedings Volume I

VIII AACCP (Architecture, Archaeology and Contemporary City Planning) symposium, Istanbul 2021

Edited by

Alessandro Camiz, Zeynep Ceylanlı and Özge Özkuvancı

DRUM Press Istanbul, 2023

CITIES IN EVOLUTION DIACHRONIC TRANSFORMATIONS OF URBAN AND RURAL SETTLEMENTS

Proceedings of the VIII AACCP symposium, Volume I

VIII AACCP (Architecture, Archaeology and Contemporary City Planning) symposium, Özyeğin University, Istanbul, April 26th May 2nd 26 2021

Edited by:

Alessandro Camiz, Zeynep Ceylanlı and Özge Özkuvancı

DRUM Press, Istanbul, 2023 ISBN: 978-1-4710-8630-4 Printed by Lulu.com, Raleigh, NC, USA

Dynamic Research on Urban Morphology books, 3

Book series directed by Alessandro Camiz http://labs.ozyegin.edu.tr/drum/books/

Copyright © 2023 Alessandro Camiz

All the papers in this volume were double peer-reviewed by the symposium's scientific committee.

The editors of this volume decline all responsibilities for the images published in this volume, the authors are responsible for the images provided in their paper.

AACCP (Architecture, Archaeology and Contemporary City Planning)
General coordinators:

Per Elias Cornell, University of Gothenburg, Sweden **Giorgio Verdiani**, University of Florence, Italy **Liisa Seppänen**, University of Turku, Finland

Özyeğin University, Faculty of Architecture and Design, Dynamic Research on Urban Morphology-DRUM laboratory, Diachronic transformations of the built environment https://labs.ozyegin.edu.tr/drum







"CITIES IN EVOLUTION". DIACHRONIC TRANSFORMATIONS OF URBAN AND RURAL SETTLEMENTS. PROCEEDINGS, VOLUME I

VIII AACCP (Architecture, Archaeology and Contemporary City Planning) Symposium CITIES IN EVOLUTION. DIACHRONIC TRANSFORMATIONS OF URBAN AND RURAL SETTLEMENTS

Organized by the Dynamic Research on Urban Morphology-DRUM laboratory, Özyeğin University, İstanbul, Turkey, April 26th-May 2nd, 2021

With the patrociny of:

Embassy of Italy in Turkey International Council on Monuments and Sites. ICOMOS TÜRKİYE

International Council on Monuments and Sites. Consiglio Nazionale Italiano dei Monumenti e dei Siti

"Storia della città", Centro internazionale di studi per la storia della città, fonti d'archivio e patrimonio architettonico-ambientale Cyprus Network of Urban Morphology (CyNUM) Vlahsaray Panagia (Paramythia) Greek Orthodox Church Foundation in Fener Comitato scientifico ICOMOS Italia sulle città e villaggi storici (CIVVIH) Le Cordon Bleu, Istanbul

In collaboration with:

After the Damages International Academy, Italy

General coordinators of AACCP:

Per Elias Cornell, University of Gothenburg, Sweden

Giorgio Verdiani, University of Florence, Italy Liisa Seppänen, University of Turku, Finland

Symposium chairs:

Alessandro Camiz, Özyeğin University, Turkey Zeynep Ceylanlı, Özyeğin University, Turkey

Organising committee:

Zeren Önsel Atala, Özyeğin University, Turkey Federica Maietti, University of Ferrara, After the Damages International Academy, Italy Manlio Montuori, University of Ferrara, After the Damages International Academy, Italy Fabiana Raco, University of Ferrara, After the Damages International Academy, Italy Claudia Pescosolido, University of Ferrara, After the Damages International Academy, Italy Ezgi Cicek, Özyeğin University, Turkey Pelin Günay, Özyeğin University, Turkey Özge Özkuvancı, Özyeğin University, Turkey Pelin Arslan, Özyeğin University, Turkey Louai Al Hussein, Özyeğin University, Turkey

Sponsors:

Pekerler insaat http://www.pekerler.com.tr/tr/ Trakya Grup Cam San. Tic. Ltd. \$ti. https://trakyagrup.com.tr/ Litech Engineering, Tic. Ltd. \$ti http://www.litech.com.tr

Contacts:

Email: aaccp.2021@amail.com Web: https://aaccp2021.wordpress.com Hashtaa for social networks: #aaccp2021 https://www.facebook.com/aaccp21

Scientific committee:

Alessandra Ricci, Koc University, Turkey Brenda Scheer, University of Utah, USA Marco Gioraio Bevilacaua, Università di Pisa, Italy Mosè Ricci, University of Trento, Italy Antonio Pietro Latini, Jiangsu University, PRC Andreas Georgopoulos, National Technical University of Athens, NTUA, Greece Pablo Rodríguez-Navarro, Univesitat Politècnica de València, Spain Wowo Ding, Nanjing University, PRC Livia Bevilacqua, "Sapienza", University of Rome,

Latife Summerer, ARUCAD - Arkin University of Creative Arts and Design, Cyprus Luca Zavagno, Bilkent University, Turkey Müge Şevketoğlu, Cyprus International University, Cyprus

Marcello Balzani, Università degli Studi di Ferrara, Italy

Marko Rukavina, University of Zaareb, Croatia Teresa Colletta, University of Studies of Naples "Federico II", Italy

Elena Konstantinidou, National Technical University of Athens, NTUA, Greece Nicola Marzot, Università degli Studi di Ferrara,

Banu Manay, Kadir Has University, Turkey Marco Trisciuoglio, Politecnico di Torino, Italy Ivor Samuels, University of Birmingham, UK Paolo Carafa, "Sapienza", University of Rome, Italy

Antonella Greco, "Sapienza", University of Rome, Italy

Anna Wyn-Jones Frank, Tenabom Architects, Sweden

Orazio Carpenzano, "Sapienza", University of Rome, Italy

Ruxandra-Iulia Stoica, The University of Edinburgh, UK

Tolga Ünlü, Cukurova University, Turkey

Massimo Angrilli, Università degli Studi G.

d'Annunzio Chieti-Pescara, Italy

Olimpia Nialio, Hokkaido University, Japan

Matt Bell, University of Maryland, USA

Giovanni Fusco, Université Côte d'Azur, France

Martin Ebert, Norwegian University of Life

Sciences, Norway

Mauro Volpiano, Politecnico di Torino, Italy

Sofie Kirt Strandbygaard, Technical University of

Denmark, Denmark

Gaetano Ginex, Mediterranean University of

Reggio Calabria, Italy

Michael Barke, Northumbria University, Newcastle

upon Tyne, UK

Anna Irene Del Monaco, "Sapienza", University of

Rome, Italy

Emma Harutyunyan, National University of

Architecture and Construction of Armenia,

Armenia

Jan Gadeyne, Temple University Rome, Italy

Per Elias Cornell, University of Gothenburg,

Sweden

Giorgio Verdiani, University of Florence, Italy

Liisa Seppänen, University of Turku, Finland

Orhan Hacıhasanoğlu, Özyeğin University, Turkey Sinan Burat, Mersin University, Turkey

Florian Nepravishta, Polytechnic University of

Tirana, Albania

Alessandra Capuano, "Sapienza", University of

Rome, Italy

Alper Ünlü, Özyeğin University, Turkey

Raimundo Bambó, Universidad de Zaragoza,

Spain

Burak Asiliskender, Abdullah Gul University, Turkey

Mirjana Roter-Blagojevic, University of Belgrade,

Serbia

Małgorzata Hanzl, Lodz University of Technology,

Poland

Roberta Spallone, Politecnico di Torino, Italy

Ornella Iuorio, University of Leeds, UK

Özlem Altınkaya Genel, Hanze University of

Applied Sciences Groningen, The Netherlands

Wolfgang H. Börner, Museen der Stadt Wien,

Austria

Nadia Charalambous, University of Cyprus, Cyprus

Ayşe Sema Kubat, Istanbul Technical University,

Turkey

Darko Reba, University of Novi Sad, Serbia

Aslıhan Ünlü, Özyeğin University, Turkey

Anda Scupin, Universitatea Tehnica de Constructii

Bucuresti, Romania

Nicola Santopuoli, "Sapienza", University of Rome,

Murat Sahin, Özyeğin University, Turkey Éva Lovra, University of Debrecen, Hungary

Özlem Köprülü Bağbancı, Uludağ University,

Marko Kiessel, ARUCAD - Arkin University of

Creative Arts and Design, Cyprus

Marco Cadinu, University of Cagliari, Italy

Hülva Turaut, Özveğin University, Turkey

Danica Stankovic, University of Nis, Serbia

Sercan Sağlam, Koç University, Research Center

for Anatolian Civilizations (ANAMED), Turkey

Nir Buras, Classic Planning, USA

Tomasz Bradecki, Silesian University of Technology,

Poland

Matteo Ieva, Politecnico di Bari, Italy

Pier Federico Caliari, Politecnico di Torino, Italy

Thomas Greene Rankin, California Polytechnic,

USA

Giuseppe Strappa, "Sapienza" University of Rome, Italy

Paolo Carlotti, "Sapienza" University of Rome, Italy

Giuseppe C. Arcidiacono, Università

Mediterranea di Reggio Calabria, Italy

Renato Capozzi, University of Studies of Naples

"Federico II", Italy

Gjergj Islami. Polytechnic University of Tirana,

Albania

Francesca Romana Stasolla, "Sapienza",

University of Rome, Italy

Konstantinos Tziampasis, Excavation project,

Roman Villa of Loutraki (Corinth), Greece

No'man M.H. Bayaty, Tishk International University,

Iraa

Sebnem Hoskara, Eastern Mediterranean

University, Cyprus

Nevter Zafer Cömert, Eastern Mediterranean

University, Cyprus

Table of Contents

Exploring the ever changing urban form with a Distributed Virtual Conference Environment (DVCE)	4
Alessandro Camiz	
Zeynep Ceylanlı	
Özge Özkuvancı	
AACCP 2021 CALL FOR PAPERS	11
Design, Aesthetics, Built Environment and the Question of Time. Sketching a program	12
Per Elias Cornell	
Anan Wyn-Jones Frank	
Discovering the Mediterranean. Itineraries of travellers between eighteenth and twentieth centuries in Abruzzo region	16
Massimo Angrilli	
Valentina Ciuffreda	
Network strategy for culture-based development and revitalization of rural areas in Abruzzo	28
Laura Vivola	
Claudia Genitti	
Raffaello Fico	
Territorial sections: a tool for the landscape morphological reading and modeling. The experience of Castelvecchio Calvisio Workshop 2020	46
Giulia Bertola	
Fabrizio Natta	
Francesca Ronco	
Post seismic typological transformation of three mediaeval houses, Castelvecchio Calvisio (AQ).	54
Alessandro Camiz	
Giulia Bertola	
Özge Özkuvancı	
Online summer school in Castelvecchio 2021	60
Darko Reba	
Olivera Markovic	
Fabrizio Natta	
A Digital Humanities Project: Photogrammetry of Ertokus Caravanserai and Incir Han	70
Nur Erdemci	
Güzden Varinlioğlu	
Digital survey as a base for the recovery of Mezzana settlement, Tuscany: a multidisciplinary reconstruction activity	86
Giovanni Anzani	
Riccardo Sinni	
Baghdad Unesco heritage site. Memory of Places. New design museum and cultural center	108
Riccardo Renzi	
Between past and present: Aqua Virgo through the time	120
Maria Elisa Amadasi	
The Equisolar Axis in Urban Morphology: Pompeii, the Solstices and Sunlight Irradiation Ilaria Cristofaro	132

A hypothesis for the redevelopment of the Archaeological Park of Agrigento	140
Fabio Guarrera	
Mirco Cannella	
Painted landscapes from another age: what the Vasari's frescoes in Palazzo Vecchio, Florence, tel urban fortifications	ll about 152
Giulia Emilio	
Giorgio Verdiani	
The Castle of Cerretaccio. Studies for the material history and conservation.	166
Michele Coppola	
Ambra Maramai	
Explicit Restoration	182
Vidal Gómez Martínez	
Life-Saving Stations on Black Sea Coast of Istanbul as a Coastal Heritage: Threats and Potentials Mustafa Tahir Ocak	190
Zeynep İnan Ocak	

Painted landscapes from another age: what the Vasari's frescoes in Palazzo Vecchio, Florence, tell about urban fortifications

Giulia Emilio Dipartimento di Architettura, University of Florence, Italy giulia.emilio@stud.unifi.it

Giorgio Verdiani Dipartimento di Architettura, University of Florence, Italy

Keywords: Military Landscape, Digital Reconstruction, Renaissance

Abstract

Palazzo Vecchio is a cultural-historical centre full of elements from different periods able to offer multiple ideas and reflections. Inside there are objects, rooms and environments that document many years of history interacting with many other realities and contexts. The "Hall of the 500", the large audience hall restored by Giorgio Vasari commissioned by the grand duke Cosimo I, shows in its sumptuous wall paintings the views of cities, places and landscapes, captured in scenes of war and siege. It is possible to observe the city walls of Pisa, the Towers of Siena and Livorno, the military fortifications of Porto Ercole and San Vincenzo, the Mediterranean coasts and the inland valleys. Different places, conquered by the Medici family, which branch off throughout Tuscany and characterize the territory. These places today appear transformed and modified, in part or not, in the landscape and urban fabric. In some cases, it is still possible to find the remains of the sixteenth-century defensive buildings, while in others there is no longer any trace, or at most only few remains. Instead, they are legible in the paintings that identify their elements and characteristics. The opportunity arises for a comparison between real and painted architecture. From this point of view, the frescoes in the hall not only have value as artistic works but also as historical sources and documents able to tell through painting the conformation of the sites represented with well-defined details and historical reliability. Comparing the paintings with today's urban and landscape fabric, analogies and discrepancies appear, present, missing and added objects that allow to reconstruct the analyzed structures, and also to catalogue them according to the level of knowledge acquired with a good degree of reliability of the source.

With these assumptions it was possible to model the painted defensive structures in 3D, using not only the frescoes but also writings, drawings and archive plans and also to catalogue it. A map was then edited to identify the level of knowledge achieved with each model. The aim is to increase knowledge of historical and cultural structures to enhance the city's cultural heritage.

Introduction

This report summarizes the procedure adopted to analyze and study the six large paintings made by Giorgio Vasari (1511-1574) from 1566 to 1571 in order to broaden the knowledge of the territories and military structures of the fourteenth and sixteenth centuries represented in the frescoes. The views of the Tuscan landscapes in the background of the paintings characterize the setting of this particular collection of memorable and heroic (that is, those which had seen the Florentines prevail) battles, conducted by the Medici family and the city of Florence. They were commissioned by Cosimo I (1519-1574) in the context of a large and ambitious renovation program of the Sala Grande, now called the Salone dei Cinquecento, in Palazzo Vecchio. The history of the Palace dates back to the 13th century, since then many extensions and renovations already took place, always linked to political and cultural events of the city of Florence. With the death of Lorenzo "the Magnificent" Dei Medici in 1492, Florence was governed severely by the Dominican friar Girolamo Savonarola. The renovation of the government building was functional to the friar's reform program. It was necessary to build a hall capable of accommodating the members of the new city council, which was richly increased: the Salone dei Cinquecento, characterised by its austere nature, in line with the political vision of Savonarola. When Cosimo I became Lord of Florence, he felt the necessity to radically restructure this hall, to be the place to represent republican liberties. Going back to his family's tradition of patronage, Cosimo supported the arts as a means of strengthening his image as an absolute Lord and surrounded himself with refined artists. In this climate of centralization of power, Vasari becomes the main interpreter of the will of the duke, who places him in charge of the works. The extensive renovation

program included many parts of the hall such as the paintings. The ultimate goal of the architect was to praise and glorify the Medici family, Cosimo I, and the greatness of the city of Florence.

Three pitched battles relating to the Pisa war were reproduced on the west wall and three battles concerning the Siena war on the east wall. The historiographic character of Vasari's paintings allows us to consider these frescoes not only as important artistic works, but also as historical documents, reliable sources that accurately report the architectural and environmental past of Medici Tuscany. In the preparatory phase of the frescoes, the defensive structures and the topography of the places are studied with extreme accuracy through the execution of sketches and drafts of the landscape and architectures, by Vasari's collaborators, who were sent to collect information directly on the site.

Cycle	Title	Date of realizati on	Date of the event	Position in the Hall	Authors
War with Pisa	Assault to Pisa	1568	1499	North- West	G. Vasari and collaborators
War with Pisa	Maximilian I ends the siege in Livorno	1567	1496	Centre- West	G. Vasari and collaborators
War with Pisa	Defeat of the Pisan army at the St. Vincent Tower	1569	1505	South- West	G. Vasari and collaborators
War with Siena	Assault to the Siena fortress near the Camollia's gate	1570	1554	North- East	G. Vasari and collaborators
War with Siena	The fall of Porto Ercole	1570	1555	Centre- East	G. Vasari and collaborators
War with Siena	Pietro Strozzi defeated in the Scannagallo battle, Valdichiana	1571	1554	South- East	G. Vasari and collaborators

Tab.1. Classification of the frescoes in the "Salone dei Cinquecento" Hall.

Of the six frescoes, three were selected: "Maximilian removes the siege of Livorno", "Defeat of the Pisans at the tower of San Vincenzo" and "Presa di Porto Ercole". These three subjects developed the basis for a practical and technologically advanced approach to the documentation, interpretation and communication of the contents, represented as an artistic form. The central location of this study is, therefore, the Salone dei Cinquecento, to then expand to the places represented on its walls. The project was born, in fact, during the digital survey of Palazzo Vecchio, commissioned by the City Municipality to the Dipartimento di Architettura of the University of Florence. The survey has been essential for all types of analyzes, that were subsequently made, providing a reliable, accurate metric model capable of offering certain insights into the proportions among the parts present in each work.

Survey Methodology

Six 3D laser scanners units were used for the digital survey operations. These collected a considerable amount of data (5500 scanning stations carried out in about 21 days of detection). Two in particular were used for the Salone, the 3DLS CAM/2 FARO with 330 metred range and 2 millimeters accuracy at 10 m distance, and the 3DLS CAM/2 FARO Focus-3D 70s with 70 metres of range and one millimetre accuracy at 10 metres distance. From this survey it is possible to obtain the 2D reproduction of the orthographic and perspective drawings, typed down in Autodesk. Within the perspective drawings, the three photographic images of the examined frescoes were repositioned, which entered as a reference in the CAD tracking operations. For the photographic survey of the Salone, a NIKON D800E was used, provided with a DSLR camera with a resolution of 36.3 Megapixels, with two different lenses: a Nikkor zoom 24-120mm F4 and a Nikkor zoom 70-300mm F4.5. The former lens made it possible to obtain high-resolution shots of the individual paintings and of the overall space of the hall; with the latter, photogrammetric details of the architectures shown in the background and of the main details of each pictorial work were acquired. All the shots were subsequently processed to correct the distortions of the lenses in use and therefore the perspective distortions based on the LS3D survey.

Outside the palace, three other photographic surveys, in the historical sites of the battles (Livorno, San Vincenzo, Porto Ercole), were carried out. The tools used are the same as those used for the Salone. In this way, material relating to the territory, to the conformation of places, villages and cities was collected to be analyzed and compared with the Tuscan landscape views painted in the hall.

3D reconstruction and analysis

For all paintings the same methodology of analysis and 3D reconstruction was used, both to keep the common thread of the whole research clear, and to better highlight the differences between the three locations: Porto Ercole, San Vincenzo and Livorno. The work phases were carried out in the following order: compositional analysis, analysis of the battle, study of the landscape, study of the architecture and fortifications and 3D reconstruction, final reading of the results. The compositional analysis of the paintings proved to be of primary importance. Vasari chooses, for the six large wall frescoes, muted colors and light chiaroscuro in such a way as to mitigate the force of the gigantic figures represented in the foreground. Vasari creates the paintings using imaginary diagonals and reference lines, a wide range of variation is allowed between the effective perspective of the places, and the crushing and alteration needed to compose scenarios and figures. Each painting is studied on three different levels. In the foreground stand the gigantic figures of captains, lords and emperors who took part in the battles. Many of them are dressed in old-fashioned clothes and accompanied by symbolic objects, to highlight the value and power they owned. Further the battle scenes, the clashes between the militias, the cavalry and the infantry fighting. And furthermore the banners, the coats of arms and the flags flying between the heads of the soldiers, armed advancing accompanied by drums and trumpets. In the end, beyond the battle, appear: coasts, forests, valleys, perched citadels, watchtowers, entire cities defended by walls. These structures too are caught in the heat of battle, during sieges and assaults. The defensive structures appear, therefore, invaded, destroyed or still intact in the midst of the defense action.

The next step: historical research.

The capture of Porto Ercole is part of the more general scenario of the war with Siena and takes place between May and June 1555. The story in the fresco concerns one of the last phases of the war. Following the fall of Siena on April 17, 1555, the few surviving, who escaped the capture of the city, decided to continue the resistance under the command of Piero Strozzi. The only help from the outside could have come only to Porto Ercole. There Strozzi gathers the Franco-Sienese troops and fortifies the place waiting for the Turkish fleet of Dragut Rais. On the opposite front the imperial troops of Charles V are deployed. The frescoes entitled "Maximilian removes the siege of Livorno" and "The defeat of the Pisans at the tower of San Vincenzo" regard two battles linked to the Pisa War. In 1406, following the fall of Pisa, the city passed under the Florentine dominion. However the Pisan independence forces have not subsided. When Charles VIII, King of France, goes to Italy directed to the Kingdom of Naples, to claim the rights of the Angevins, Pisa creates an alliance to recover the old territories. In this context, in 1496 the emperor Maximilian, an ally of Pisa, attacked Livorno, which however strenuously defended itself and forced Maximilian to retreat. Between 1494 and 1509 Pisa rebelled several times against Florence so as to be garrisoned by Florentine troops. It is in this climate of revenge that the "Battle of San Vincenzo" takes place between Florentines and Pisans on 17 August 1505. The captain Bartolomeo d'Alviano, together with about a thousand men from the Sienese Maremma, rushes to the aid of the Pisans. The Florentines tried to stop him, sending an expedition of about 1200 armigers commanded by Ercole Bentivoglio. He has the intention of attacking near the Tower of S. Vincenzo, a strategic point that makes the place easily defensible. The clash ends with the victory of the Florentine army.

The research continues with the inspection of the three battle sites. The aim is to better study the place and the remains, carry out the photographic survey, find the prevalent point of view chosen by Vasari to represent the scenes of the painting, and to relocate its on the territory. Vasari sends his collaborators to the territories of the battles with the task of drawing sketches of the landscape and thus being able to evaluate the appropriate points of view to set the events. The composition of the painting exceeds the geometric construction rules and resorting to various "licenses" in order to obtain a more impressive and dynamic result. During the survey in Porto Ercole, the search for the point of view required a significant exploration of the area. Looking at the painting, in the background, the coast between the sea and the land appears. Galeries, troops and encampments settle around eight military forts. The place today appears invaded by nature, the dense Mediterranean scrub and the vegetation extend up to the rocky coast. On the heights of the woods and in the basin on which Porto Ercole rests the more rigorous and geometric profile of the port unfolds, flanked by the houses of the village. Even today it is possible to see the traces of the medieval walls of the Rocca and the Spanish stratifications built later. Clearly visible along the road leading to Porto Ercole appears the Isolotto, a very small island, a characteristic natural element of the place. Two fortifications are visible on the crests of the nearby mountains: Forte Stella and Forte Filippo, built after the battle. From the

Forte Stella, the point of view adopted by Vasari can be identified. The comparison between the real territory and the painted territory shows correspondences among the promontories, the coast and the vegetation, but also some discrepancies, for example, the elongated strip of land of the Isolotto is eliminated in the fresco. It can be seen that Vasari adapts the painted area to his scenographic and celebratory needs, for instance, by raising the horizon line to give more space to the clash and better show the forts. Of the eight defensive forts built, almost nothing remains.

The survey in San Vincenzo shows how today the tower and the landscape are very different. The strong presence of woods and nature are prevalent in the fresco. The only architectural feature present in the area is the tower itself, which overlooks the surroundings and the main road. The road reveals the identity of the place: a junction to nearby cities and a point of communication with the other coastal towers. The same view of this area today appears built and strongly altered. Non-homogeneous urbanization is dominant, not always a good example of contemporary architecture. The tower is still present, but modified. A long series of interventions and restorations transformed its appearance. On one side of the buildings are linked to the walls of the tower themselves, on the other side a public square and the coast open up. The pitched roof was replaced by the battlements, the lack of the entrance door, the absence of overhanging elements present in the painting, as well as the opening of a new door at the roadway level. We can trust the original shape of the tower as it appears in the fresco, on the contrary the landscape is not entirely realistic; there are several discrepancies between what is painted and what is present in the area. Probably, the architectpainter choosed to mix more points of view to represent the beauty of the coast and also to tell the salient episodes of the battle. The forest, for example, could have been inserted to represent the arrival of the Medici troops. At the same time, this setting of the fresco serves the artist to enrich the scenography with inserts typical of the territory and Tuscany architecture, as in the case of the fortified village present in the setting. The village could represent the fortress of Populonia which, however, it has some significant differences.

As for Livorno, the point of view chosen by Vasari and his collaborators appears today to be largely altered by the urban expansion and development of the port. The residential settlement grew between the fortification system of the fifteenth century. The landscape around the walls, that surrounded the city and the coast, appears to have changed greatly. Of the five towers present in the painting, only some are still present and in good condition (such as the Marzocco tower and the lighthouse), the others no longer exist. To search more precisely the point of view of the painting, it was decided to look at the area using Google Earth, which, thanks to the aerial view, allows one to travel around the city without losing sight of the main objects of study. Once the main possible points were identified, these were also verified on the territory, and the most probable was therefore chosen on the basis of the greatest visual correspondence with what Vasari painted. The chosen position allows to see the Marzocco tower and the landscape behind it. Unfortunately, due to the actual port and constructions, the other towers, the old fortress and the walled village are completely blocked from view.

The reconstruction of the defensive system of the three scenes represented was possible thanks to the careful analysis and research carried out up to this point. The following paragraphs recount the steps of the work from the historical-artistic study of the representation of the battle, to the 3D drawings of the fortifications.

The defensive system of Porto Ercole

The defensive system of Porto Ercole, built for the battle against the Medici and their allies, consisted of eight fortifications. Unfortunately, it is not known who the creator of these buildings is. From the documents of the time, it is clear that more people actually contributed to the strategic decisions. Piero and Leone Strozzi were certainly involved in the transition between the design and executive phases. Paul de la Barthe, a French military engineer who was involved in the fortification works in Maremma, was also involved. We have received various descriptions of individual forts, collected from the writings of the Florentine military, who, when they conquered a position, reported the territory taken on paper. From the information obtained it is possible to make some observations. The eight forts had to be for the most part small, had to perform specific functions and were equipped with buildings and service facilities, such as warehouses or remittances, some of which were close to waterways. The largest building was the Rocca, while the smaller ones were Fort Guasparino, Ercoletto and Sant'Ippolito. Archival plans have only been found for some of the forts, and graphical scales are indicated only for some of them. The plant of Fort Sant'Ermo, for example, is shown in the Braccia fiorentine measure.

The defensive system of San Vincenzo

Historical research on defensive structures shows how the 15th century towers built on the coast shared the same typological pattern of shapes and composition. The San Vincenzo tower is no exception. These structures had different functions, all inextricably linked to the position and the surrounding area. They served as watchtowers against possible pirate or enemy incursions, for sighting so as to get in touch with other towers thanks to luminous or acoustic signals, or as control points for health and customs surveillance reasons. The tower of San Vincenzo had a square plan and is characterized by having a base part with very thick shoe walls on which three floors were inserted. The top consisted of a terrace that could be covered by a pitched roof. On this level, shooting platforms were built to place the Battery. The top floor was intended for the guardhouse, while the rooms below were used as housing for the garrison. Usually the first floor was occupied by the castellan. The space obtained from the base nut was often used as a water tank and was without direct entry to the outside. For safety reasons, the access to the tower was placed on the first floor and was reached via a stone staircase and a small retractable wooden element, if necessary. This could be a ladder or a small bridge. The internal vertical connection between floors, which normally consisted of a single room, was characterized by retractable wooden stairs. The rooms were lit by small windows that allowed the surrounding area to be kept under control. The tower was also flanked by small buildings, used as ovens, stables or sheds; it was probably also flanked by a small vegetable garden.

Defensive system of Livorno

From the fresco it was possible to identify the coastal towers, the lighthouse, the walled village and the Old Fortress. These structures as a whole characterize the defensive structure of the village. From the painting it is possible to clearly identify the general appearance, the geometric, volumetric and spatial shape and the position in the territory, in which they are inserted. The Farone or Fanale (1302), the Torre del Marzocco (1439), the Torre del Magnale, the Torre della Rocchetta and the Torre del Palazzotto. The Fanale and Torre del Marzocco are the largest in size. The Torre del Marzocco is the highest (54 m), the other three towers have heights around 30 meters.

The interventions made by Giambacorti in 1392 are evident from the reconstruction, such as the walls that surrounded the entire settlement. These walls had to have no embankment, isolated and equipped in the corners of some towers. The enclosure measured one thousand and six hundred fathoms (approximately 933.76 meters). If the walls defending the port were also considered, it is then to arrive at two thousand and two hundred braccia. They started west, where the Porta a Mare was and continued north towards the Porta a Terra, then turned in a semicircle. Via Maestra (now San Giovanni still existing) connects the two gates.

3D reconstruction methodology

To model the fortifications defensive system depicted by Vasari, the information obtained during the analyses and surveys were processed and compared with each other. The reconstruction took place in three phases. First of all, the plan of the individual structures was drawn. For the fortifications and towers, in which the plans with their respective dimensions were found, it was possible to convert the Braccia Florentine into meters and then scale the plan according to the measurements obtained. For the architectures, the original plants have not been found, other sources of information have been used: the frescoes by Vasari and other artists, the reports and descriptions written by the captains of the Medici, the comparison with the territory and the morphology of the site. Secondly, the heights were reported, extruded and the main curtain wall of the fort was modelled. Later the details, the overhangs and openings and the characteristic elements of the sixteenth-century fortifications were added such as the ramparts, the battlements, the walkways on the walls and the service structures present in the fresco (accommodation, remittances and storage areas). The military constructions have gradually taken a more concrete form and have been reconstructed in their main features. This procedure was followed for all the three battle locations analyzed. For San Vincenzo it was possible to model not only the external structure, but also the internal rooms of the tower. This is thanks to an ad hoc analysis carried out on the defensive coastal towers of the area dating back to 1400-1500. For the sizing of each reconstruction, the resulting shapes were compared using the two graphic scales used: Braccia Florentine and meters. The Braccia Fiorentine, used in Tuscany of 1400-1500, obviously found a greater confirmation than the measures in meters in the definition of the compositional matrices. They are clearer and more precise as they are original units in use in the design phase.

Conclusions

The final result of the 3D reconstruction of the defense systems is linked to several factors. For Porto Ercole the reconstruction of the eight fortifications is more geometrical and spatial, closely connected to the conformation of the village and Monte Argentario. For San Vincenzo a typological and architectural reconstruction of the coastal tower is obtained. While for Livorno, the five towers, the old fortress and the walled city, appear to be deeply linked to the urban aspects, such as the development of neighborhoods, roads and the seaport. The model reports a realistic as detailed as possible reconstruction of the defensive system examined. The trace left by Vasari's representation, beyond the great artistic value, becomes a fundamental historical clue, which allows the best understanding of a territory that is now transfigured. The difference in available information and the different transformation undergone in places and architectures led to a significant variation in the results obtained for the individual structures, leading to a heterogeneous final outcome. Hence the need to prepare a map able to facilitate the reading and understanding of the 3D models, showing how and which elements were reconstructed and the degree of assurance. From the analysis carried out and the sources acquired, the data obtained were synthesized through an original solution, prepared and based on a score that defines the degree of approximation of the results according to a scale of values from zero to one hundred. The sources considered are: consistency of the representation in Vasari's painting, confirmation by other paintings, the remains on the site, archival plans, historical research. If the data is missing, the score obtained is zero, if it is certain the score is one hundred, intermediate values indicate the degree of detail and the certain correspondence between the testimony and its confirmation with the other tests. The reading of the 3D models obtained is easier and more direct, not distorted in interpretation by the simple fact of appearing "resolved". Plus, it clarifies for each reconstructed element which sources have been taken into consideration, and what percentage these have influenced the choices. This is because it has not always been possible to find all the sources of the information necessary for the 3D reconstruction. For San Vincenzo an optimal source was historical research, for Livorno two other Vasari paintings, preserved in Palazzo Vecchio, concerning the battle were of great help, Finally, it can be concluded that the frescoes in the hall have always been considered in the 3D reconstruction as the main sources for the graphic and architectural choices.

The intention is to correctly classify the level of knowledge achieved, relating to all the structures and, at the same time, underline the transformation of the urban / natural landscape and the level of enhancement (as a state of fact or as a potential) of the built heritage arrived at present day from the late Renaissance scenario.

Acknowledgments

The Digital Survey of Palazzo Vecchio was conducted inside the research "Vulnerabilità sismica di edifici strategici e rilevanti, storici e monumentali posti nel Comune di Firenze - Rilievo 3D Laser Scanner di Palazzo Vecchio", on the base of an agreement between the Florentine Municipality, coordinator: Paolo Ferrara and the Dipartimento di Architettura, University of Florence, agreement coordinator: Mario De Stefano, survey coordinator: Giorgio Verdiani, sampling and data integration coordinator: Marco Tanganelli; operative survey team: Mattia Faiulo, Alexia Charalambous, Giulia Emilio, Andrea Guazzoni, Federico Nannini, Gaia Vannucci, Francesca Meli, Ilaria Bencini, Yelenia Ricci, Andrea Pasquali, with the collaboration of Paolo Capraro. The survey and data post processing were supported by the DIDALABS System of the Dipartimento di Architettura, University of Florence. The historical-artistic research, the on-site investigation, the recovery of materials, and the photographic survey were conducted with the support of Professor Giorgio Verdiani and the historian Gualtiero Della Monaca, president of the "Centro studi Don Pietro Fanciulli, Monte Argentario".

References

Allegri E., Cecchi A. (1980), Palazzo Vecchio e i Medici guida storica, S.P.E.S, Florence, Italy.

Argan G.C. (1988), Storia dell'Arte Italiana 3, Sansoni editore, Florence, Italy.

Benigno Á., Avilés, G. (editors) (2017), Defensive Architecture of the Mediterranean XV to XVIII centuries, Volume 5, Publicacions Universitat D'alacant, Alicante, Spain.

Beni, E. (2009), Populonia: dalle origini alla fondazione di Piombino, La Bancarella, Piombino, Italy. Carbone Coppellotti A., Cuccaro S. (2004), I luoghi delle battaglie in Toscana, Regione Toscana, Florence, Italy. Cecchi A. (2011), Giorgio Vasari, L'uomo e l'artista in Giorgio Vasari disegnatore e pittore, Skira editore,

Milan, Italy.

Crova C. (2018) Torri costiere di Terra di Lavoro. Storia e conservazione, Volturnia Edizioni, Italy.

Della Monaca G. (2010), la presa di Porto Ercole, C&P Adver Effigi, Italy.

Echarri Iribarren, V. (editor) (2017), Defensive Architecture of the Mediterranean XV to XVIII centuries, Volume 6. Publicacions Universitat D'alacant, Alicante, Spain.

Fiore F.P. (2018) Architettura e arte militare. Mura e bastioni nella cultura del Rinascimento, Campisano Editore, Firenze, Italy.

Guarducci, A., Piccardi M., Rombai L. (2012), Atlante della Toscana tirrenica: cartografia, storia, paesaggi, architetture, Debatte, Italy.

Kula W. (1987), Le misure e gli uomini dall'antichità a oggi, translated by Salmon Vivanti A., Storia e società, Laterza, Bari, Italy.

Muccini U. (1990), Il salone dei cinquecento in Palazzo Vecchio, Le lettere, Italy.

Nudi G.(1959), Storia urbanistica di Livorno. Dalle origini al secolo XVI, Neri Pozza editore, Venezia, Italy. Verdiani, G. Camiz, A. (2016). Modern Age Fortifications of the Mediterranean Coast: exhibition catalogue, Didapress, Firenze, Italy.

Verdiani, G. (2016), Reading the project and "reverse design": An architectural approach to digital reconstruction, in: 20th International Conference on Cultural Heritage and New Technologies 2015, vol. 1, pp. 1-15, Museen der Stadt Wien – Stadtarchäologie, Vienna, Austria.

Verdiani G. (2017), Fortifications and documentation: the case of Fortezza Vecchia in Livorno. State of the digital survey 2017, in Defensive Architecture of the Mediterranean XV to XVIII centuries, , vol. 6, pp. 311-318, Editorial Publicacions Universitat D'alacant, Alicante, Spain.

Tito Sante Centi, (1993) Girolamo Savonarola: il frate che sconvolse Firenze, Roma, Italy.

SCALE 1:500 First floor - Palazzo Vecchio SCALE 1:200 Plant of Salone dei Cinquecento



Fig. 1. Giorgio Vasari, salone dei cinquecento, tables, Palazzo Vecchio.



Fig. 2. Giorgio Vasari, The fall of Porto Ercole, photo, Palazzo Vecchio.



Fig. 3. Giorgio Vasari, Maximilian I ends the siege in Livorno, photo, Palazzo Vecchio.



Fig. 4. Giorgio Vasari, Defeat of the Pisan army at the St. Vincent Tower, photo, Palazzo Vecchio.

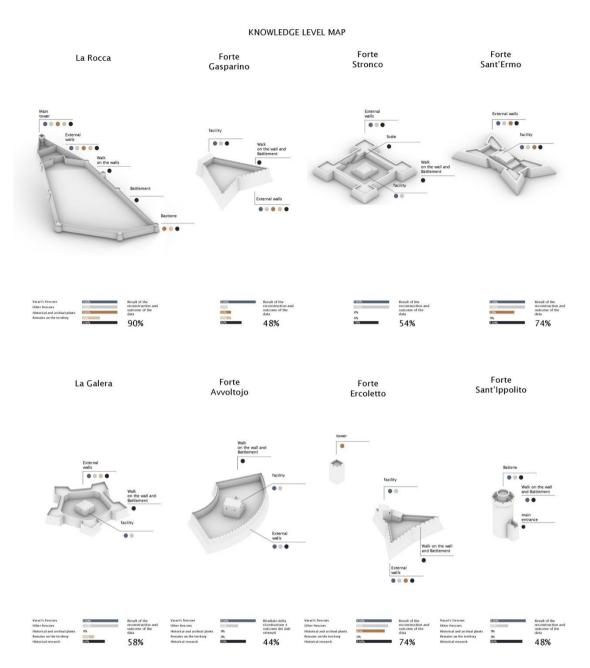


Fig. 5. Giulia Emilio, knowledge level map, 3D reconstruction, Porto Ercole.

STUDY OF THE TOWER: PROSPECTS, SECTIONS, KNOWLEDGE LEVEL MAP Section 2-2 Pitched roof 70% Result of the reconstruction and outcomes of the date Caditoia Ladder retractable rungs Facility Ladder principal

Fig. 6. Giulia Emilio, knowledge level map, 3D reconstruction, St. Vincent.

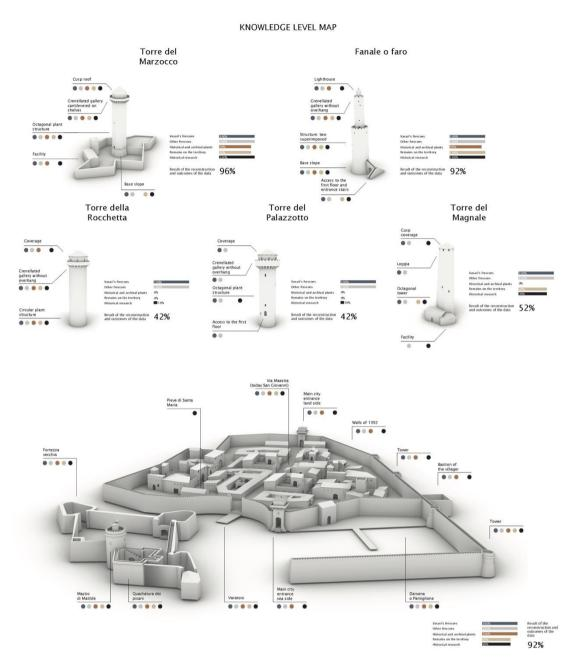


Fig. 7. Giulia Emilio, knowledge level map, 3D reconstruction, Livorno.

DRUM Press, Istanbul, 2023

Printed by Lulu.com Raleigh, NC, USA April 21st 2023 Dies Natalis Urbis Romae, MMDCCLXXVI AVC

ISBN: 978-1-4710-8630-4

Cities in Evolution. Diachronic Transformations of Urban and Rural Settlements, Proceedings of the VIII AACCP symposium, Özyeğin University, Istanbul 2021, Volume I, Edited by Alessandro Camiz, Zeynep Ceylanlı and Özge Özkuvancı, DRUM Press, Istanbul, 2023, Printed by Lulu.com, Raleigh, NC, USA

ISBN: 978-1-4710-8630-4

Dynamic Research on Urban Morphology Books, 3 Book series directed by Alessandro Camiz http://labs.ozyegin.edu.tr/drum/books/ Copyright © 2023 Alessandro Camiz

All the papers in this volume were double peer-reviewed by the symposium's scientific committee.

The editors of this volume decline all responsibilities for the images published in this volume, the authors are responsible for the images provided in their paper.

AACCP (Architecture, Archaeology and Contemporary City Planning)
General coordinators:
Per Elias Cornell, University of Gothenburg, Sweden
Giorgio Verdiani, University of Florence, Italy
Liisa Seppänen, University of Turku, Finland

Özyeğin University, Faculty of Architecture and Design, Dynamic Research on Urban Morphology-DRUM laboratory Diachronic transformations of the built environment https://labs.ozyegin.edu.tr/drum

